US Forest Service

Caring or the Land and Serving People



National Forest System

- 193 Million Acres of land (8.5 percent of the total land area of the United States
- 155 National Forests and 20 Grasslands
- In 44 States, Puerto Rico, and the Virgin Islands
- Divided into nine geographical management regions

Region 8 - Southern Region



Southern Region comprised of 14 National Forests and 2 Special Units

National Forests in North Carolina







70 the Sea

Fy 2008 Pisgah NF Greensboro Uwharrie NF Nantahala NF Croatan NF

Acres of National Forests in NC – 1,254,072
T&E Species – 29 Sensitive Species -214
Timber Sold in FY 2004 –18.2 mmbf
Special-Use Permits – 1,376
Miles of FS Roads – 2,564
Miles of FS Trails – 1,734
Miles of Perennial Streams – 5,742
Developed Recreation Sites – 190



Nantahala National Forest

- * 531,148 acres
- * 3 districts
- * 3 wilderness areas (28,900 acres)
- * 2 wild & scenic rivers (2,950 acres)

Nantahala National Forest



Pisgah National Forest

- * 512,670 acres
- * 3 districts
- * 3 wilderness areas (37,945 acres)
- * 1 wild & scenic river (3,168 acres)

Pisgah National Forest

Through the Piedmont



Uwharrie National Forest

Through the Piedmont

- * piedmont forest
- * 50,369 acres
- * 1 district
- * 1 wilderness area (5,160 acres)

Uwharrie National Forest

70 the Sea



Croatan National Forest

To the Sea

- * coastal plain forest
- * 159,886 acres
- * 1 district
- * 4 wilderness areas (31,221 acres)

Croatan National Forest





Tusquitee Ranger District Murphy, NC

- *serpentine barrens (Buck Creek)
- *Tusquitee Bald Roadless Area









Beech Creek Seed Orchard



Home of the most important historic structure on the NFsNC

& ranger station in the most rapidly growing county with NFS land.


Nantahala Ranger District Franklin, NC (Macon CO)

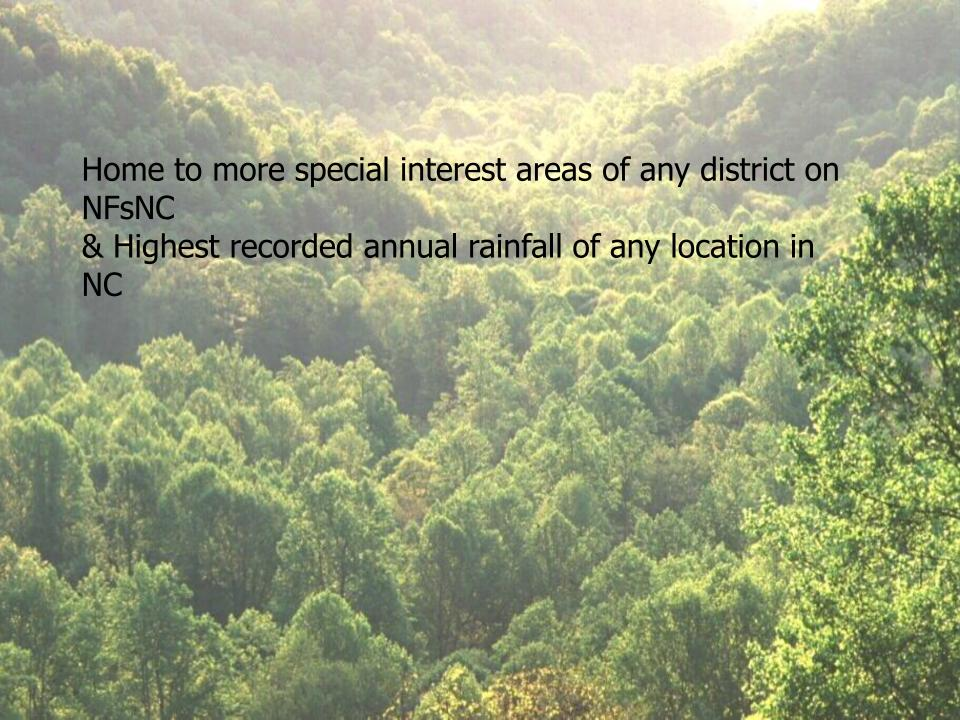


*Wilson Lick Ranger Station (circa 1913)
First Ranger Station in the Southern Region










Nantahala Ranger District, Franklin, NC

- *12 special interest Areas
- *93 inches annual precipitation











Myotis sodalis

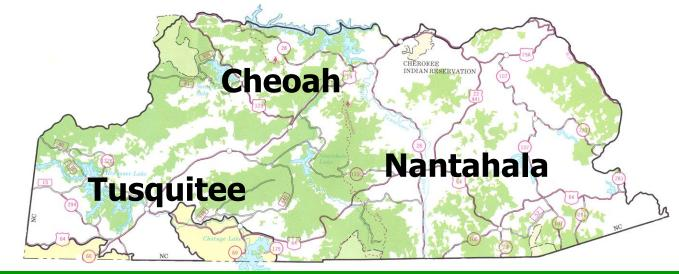


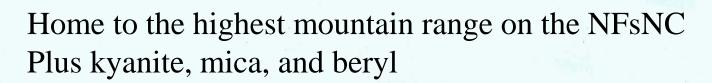
a.k.a. Indiana bat













Appalachian Ranger District, Burnsville, NC




The Black Mountains















Pisgah Ranger District, Pisgah Forest, NC



Shining Rock – 18,483 acres

Pisgah Ranger District, Pisgah Forest, NC



Cold Mountain







Cradle of Forestry: First Forestry School In America




Site of the first land purchased to become National Forest under the Weeks Act



Grandfather Ranger District Nebo, NC



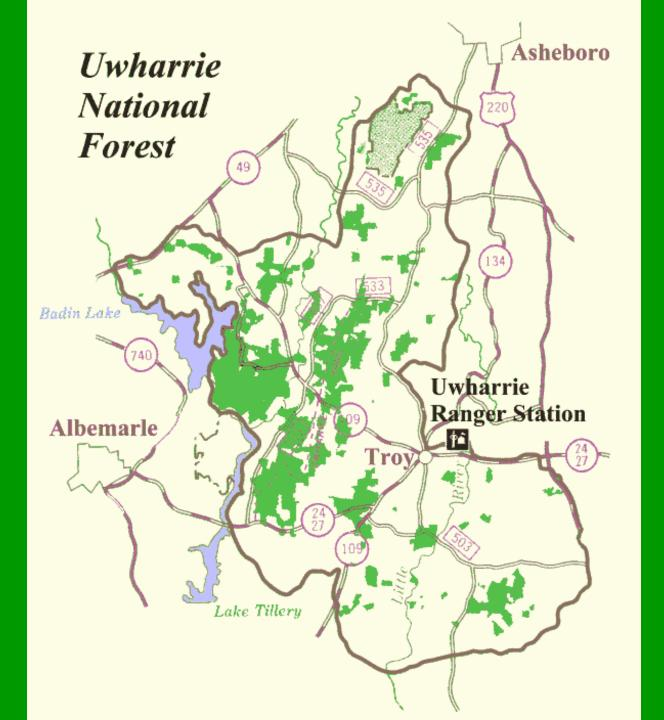




Pisgah National Forest












It's name attributed to the "lost colony" of Sir Walter Raleigh, now our National Forest most associated with fire and water

Croatan National Forest











Career Opportunities

Region 8 Trainee Program
Region 8 - Student Career Experience Program
Interns



Research Opportunities

Thesis and Dissertation Topics Subject specific research







